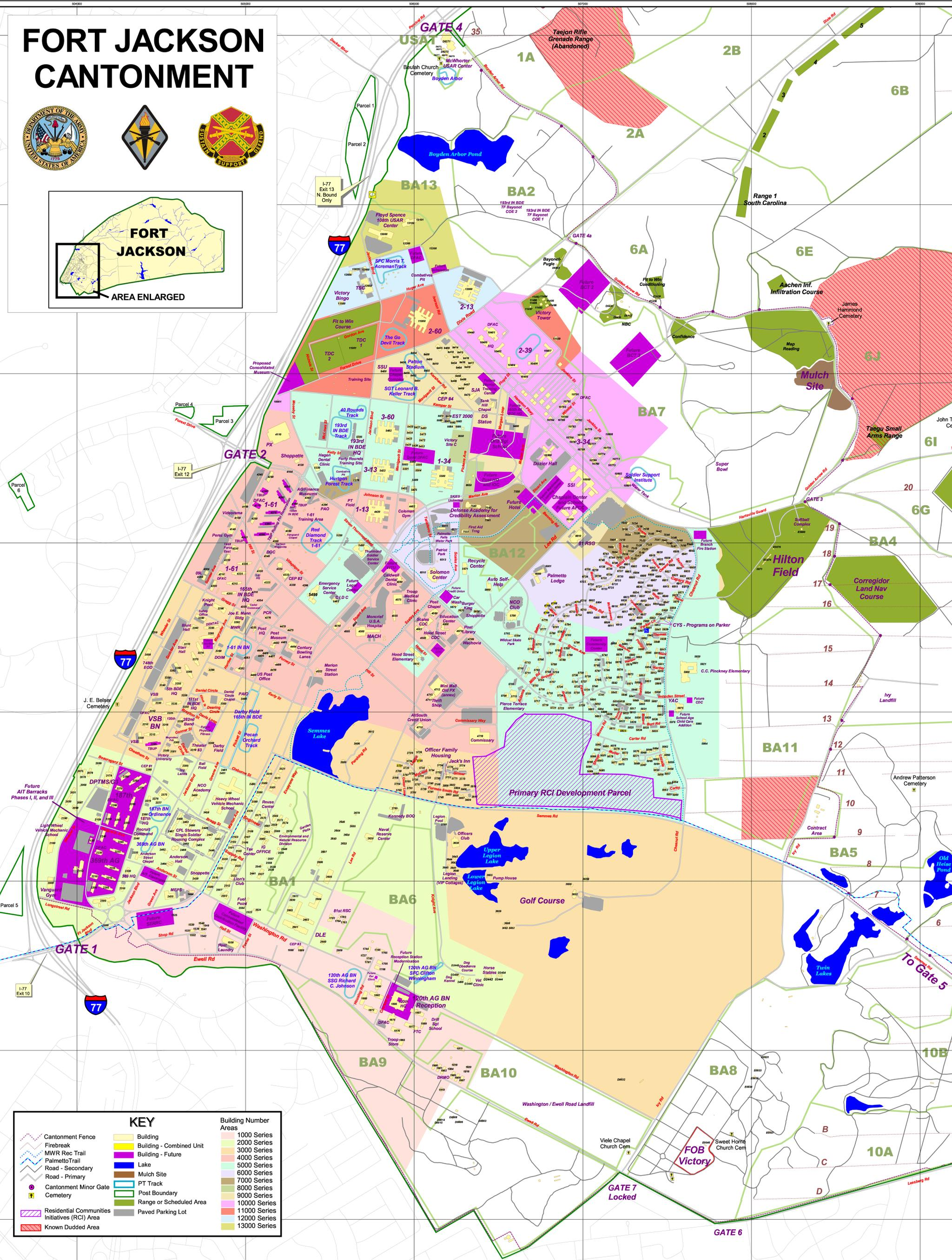
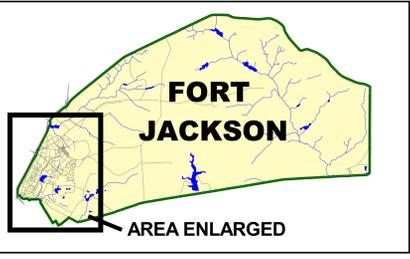
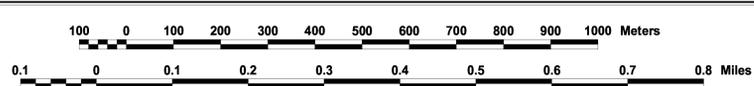



FORT JACKSON CANTONMENT



KEY		Building Number Areas	
	Cantonment Fence		1000 Series
	Firebreak		2000 Series
	MWR Rec Trail		3000 Series
	Palmetto Trail		4000 Series
	Road - Secondary		5000 Series
	Road - Primary		6000 Series
	Cantonment Minor Gate		7000 Series
	Cemetery		8000 Series
	Residential Communities Initiatives (RCI) Area		9000 Series
	Known Dudded Area		10000 Series
	Building		11000 Series
	Building - Combined Unit		12000 Series
	Building - Future		13000 Series
	Lake		
	Mulch Site		
	PT Track		
	Range or Scheduled Area		
	Paved Parking Lot		

DATE PUBLISHED: 17 SEP 2007
 SPHEROID: Geodetic Reference System 80
 PROJECTION: Transverse Mercator
 HORIZONTAL DATUM: North American Datum of 1983
 PRINTED BY: IMSE-JAC-PWE-W 09-07
 MAP POC: Mr. Jim Olsen, DLE-MP
 POC CONTACT INFO: 803-751-7271



This map is intended for official use by authorized officials of Fort Jackson ONLY.
 No part of this map may be reproduced or transmitted in any form or by any means, electronic or mechanical, including photocopying and recording, or by any information storage or retrieval system, except as expressly permitted in writing by Fort Jackson DLE-ENRD.

DISCLAIMER: This map was produced by the Fort Jackson Directorate of Logistics and Engineering, Environmental and Natural Resource Division (DLE-ENRD). Although proper GIS data development procedures have been followed in accordance with federal and industry standards, we make no guarantees or warranties, either expressed or implied, concerning the accuracy of any information contained or any other matter whatsoever, including, without limitation, the condition of the product, or its fitness for any particular purpose. The burden for determining fitness for use lies entirely with the user.